Gordie Howe International Bridge Public Information Meeting

Detroit, Michigan July 19, 2017





Introduction



What is Windsor-Detroit Bridge Authority?

- A not-for-profit Canadian Crown corporation created in 2012
- Reports to the Canadian Government through the Minister of Infrastructure and Communities
- Manages the procurement process for the design, construction, financing, operation and maintenance of the new bridge through a public-private partnership (P3)
- Will oversee the work of the P3 partner and will manage the project agreement and payments





Project Collaboration: Working with Michigan

- MDOT and the Governor's Office are active participants in the planning and consultation occurring in advance of the Gordie Howe International Bridge.
- Michigan's participation in the project is vital and MDOT plays a key role in the delivery of the project which includes supporting WDBA in:
 - US property acquisition
 - US utility relocation
 - Coordinating activities
 - P3 procurement process
 - US stakeholder interactions and community outreach initiatives.
- The Gordie Howe International Bridge will be publically-owned by the Government of Canada and the State of Michigan.









Canada Border

Agence des services frontaliers du Canada









Project History and Accomplishments

Timeline		Activity			
2001-04	•	Planning/Need and Feasibility Study			
2005-09	•	Coordinated environmental study process completed by Canada and the US			
	•	Canada determines that the Project will not have significant environmental impact, with mitigation measures			
	•	US Record of Decision (ROD) obtained			
2008-12	•	Canada land acquisition begins			
	•	Preliminary Canadian and US Port of Entry design and other preparation work begins			
2012	•	Canada-Michigan Crossing Agreement signed WDBA incorporated			
2013	-	Presidential Permit			
2014	•	Board of Directors and President and CEO are appointed for WDBA			
	-	Members are appointed to the International Authority Board			
2045	_	US Coast Guard Bridge Permit received			
2015		International Authority approves United States land acquisition Selection of key advisor firms to assist with engineering, technical			
		and legal work			
	-	Selection of fairness monitor to oversee P3 procurement process			
	•	Crossing officially named Gordie Howe International Bridge			
		Start of Early Works at Canadian Port of Entry begins P3 Procurement process launches with Request for Qualifications			
2016	•	RFQ short-listed respondents were announced			
	•	Issuance of the RFP to Proponents			
	•	Business-to-Business meetings held between Proponent teams and			
		potential contractors in Windsor, Detroit and Walpole Island First Nation			
2017	•	Announcement of multi-use path to be incorporated onto Bridge			
		Community Group-to-Business meetings held between Proponents			
	ī	and community agencies in Windsor and Detroit More than 50 positions filled at WDBA Windsor office			

Identified need for an additional crossing option

Detroit River International Crossing (DRIC) Study: 2005-2009

- A coordinated environmental study process completed by Canada, the US, Ontario and Michigan confirmed need and the location of five components:
 - Michigan Interchange to Interstate-75 (I-75)
 - 2. A US Port of Entry (POE)
 - 3. A river crossing, now known as the Gordie Howe International Bridge
 - 4. A Canadian Port of Entry
 - 5. An Ontario access road, now known as the Rt. Hon. Herb Gray Parkway (delivered by Ontario)



Evaluation Factors for Location Selection

The DRIC study assessed location alternatives for the crossings, ports of entry and access roads. The assessments were conducted in accordance with the Environmental and Technical Work Plans.

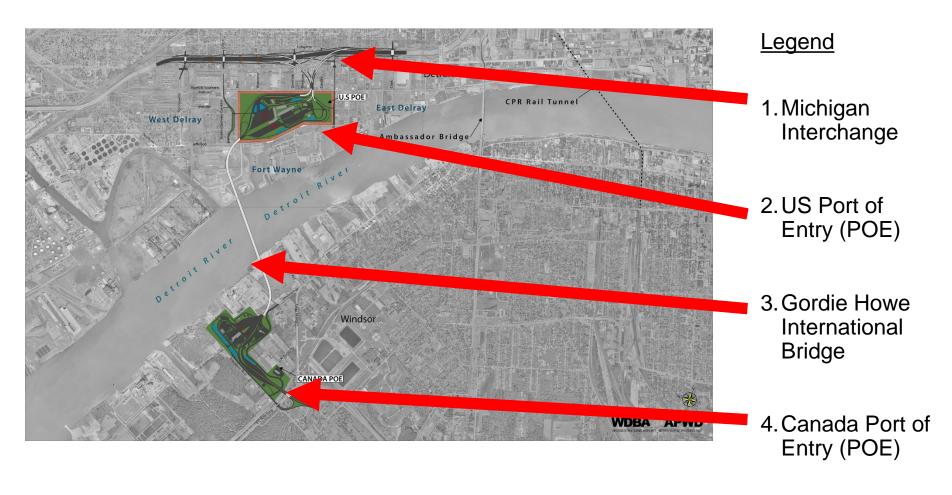
Factors	Performance Measures			
Maintain Air Quality	:	Regional Burden Dispersion		
Protection of Community and Neighbourhood Characteristics	÷	Traffic Impacts Noise Community Cohesion/Community Character	:	Acquisitions Environmental Justice Public Safety/Security
Maintain Consistency with Existing and Planned Land Use		Land Use (existing and planned) Development Plans	•	Contaminated Sites/Disposal Sites
Protect Cultural Resources		Historical Parklands	•	Archaeological Features
Protect the Natural Environment	:	Surface Water/Groundwater Environmentally Significant Species/Habitat	:	Farmland/Prime Agricultural Soils Other Natural Resources
Improve Regional Mobility		Highway Network Effectiveness Continuous/Ongoing River Crossing Capacity	•	Operational Considerations of Crossing System (River Crossing and Ports of Entry)
Cost and Constructability	•	Cost Construction Duration	•	Construction Risk



Identified the technically and environmentally preferred location of the Gordie Howe International Bridge



Project Components







Consultation and Communication

Public consultation will continue in Canada and the US throughout the project phases. The DRIC study identified many items that require public consultation prior to implementation, including:

Aesthetics, Lighting, Visual Effects

Sediment Erosion

Air Quality

Species at Risk/Invasive Species/Wildlife/Migratory Birds

Archaeology

Traffic/Local Roads

Fish/Aquatics

Vegetation/Trees

Infrastructure

Vibration

Noise

Waste/Spills/Excavated Materials

Pedestrians/Bicycling Bridges at Michigan Interchange

Water Quality/Groundwater/Stormwater/Surface Water









The Procurement Process: P3 Milestones

WDBA's procurement process is designed to choose a private-sector partner with the skills, experiences and resources necessary to design, build, finance, operate and maintain the Gordie Howe International Bridge project.

Three milestones in the partner selection process:

Current Phase Complete 2018 Private-Request for Request for **Financial** Sector Qualifications Proposals Close Partner RFP issued to proponents in Financial close includes RFQ issued July 2015 and closed October November 2016. Proposals will be extensive evaluation, contract 2015. Six submissions received. Shortevaluated according to set criteria negotiation and agreements. listed respondents announced on January to determine the Preferred 20, 2016. Proponent. Generates shortlist of up to **Generates Preferred** three respondents for RFP Proponent for Financial

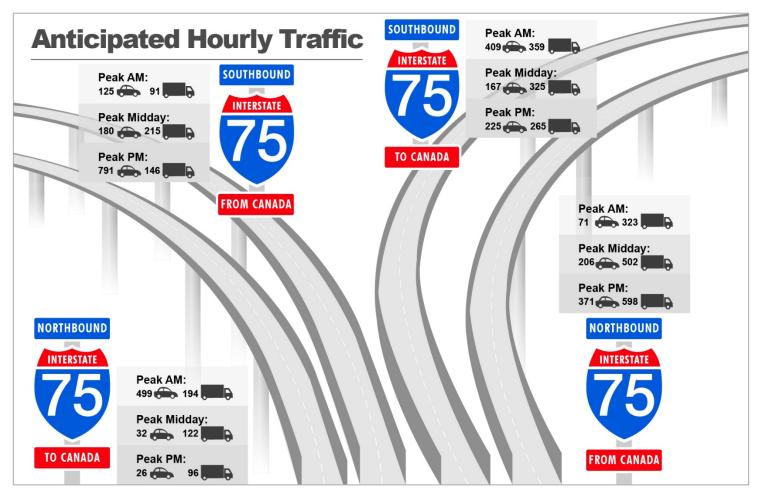
Close activities



process



I-75 Traffic Design: Anticipated Hourly Traffic

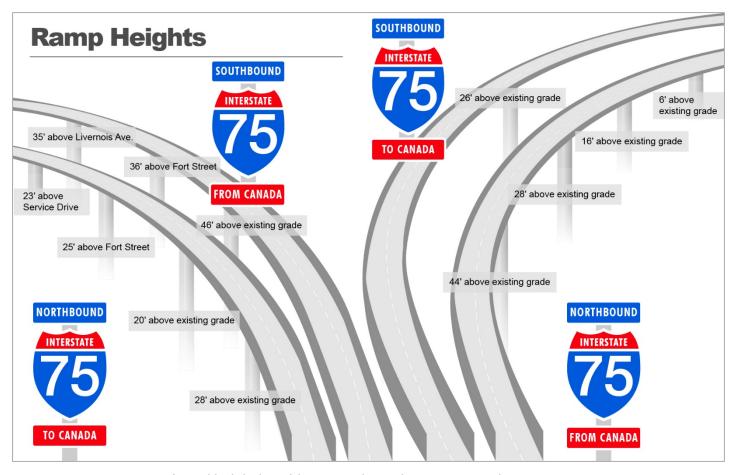


Anticipated traffic estimates are under review and may be adjusted pending survey results.





View from I-75 Interchange: Ramp Heights



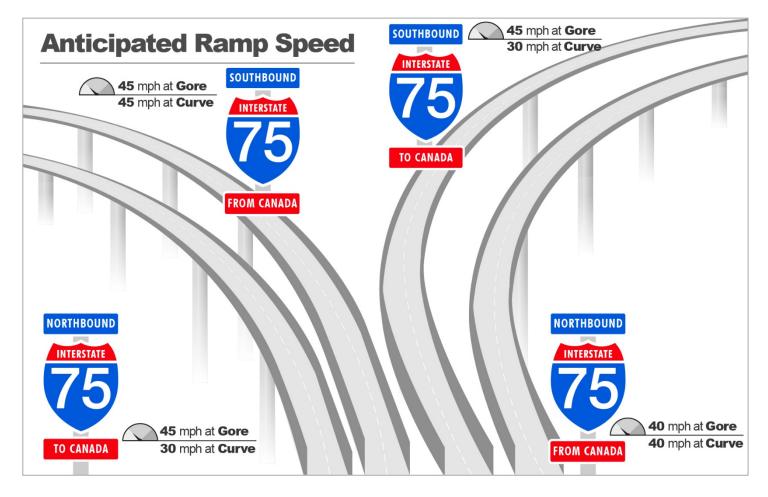
Ramp heights will begin below grade for vehicles exiting I-75 and quickly elevate to a maximum of 44-46 feet above street-level prior to descending to ground level at the Port of Entry.

Actual height is subject to review prior to construction.





I-75 Traffic Design: Anticipated Ramp Speed

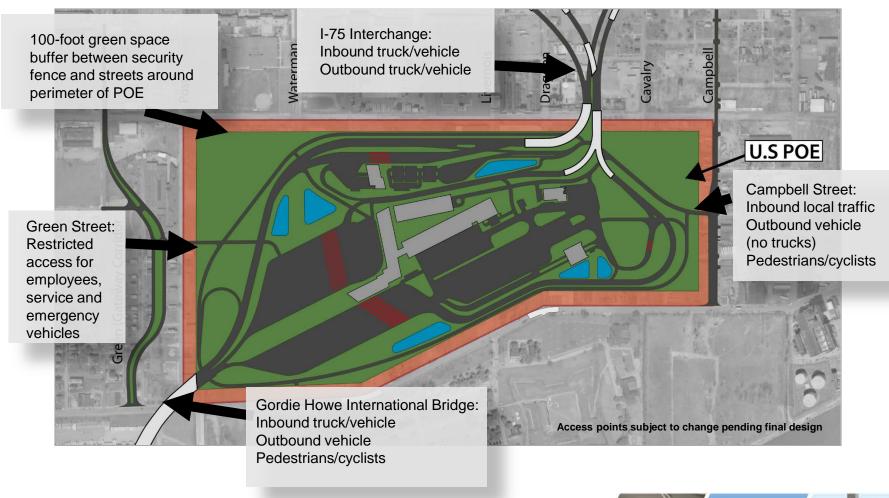


Anticipated ramp speeds are subject to change and may be adjusted prior to implementation.





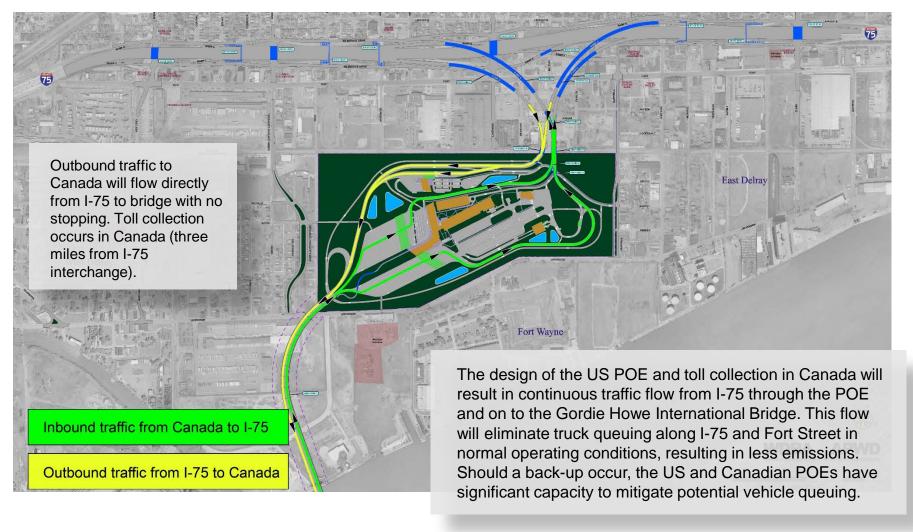
US Traffic Patterns: Anticipated Access Points







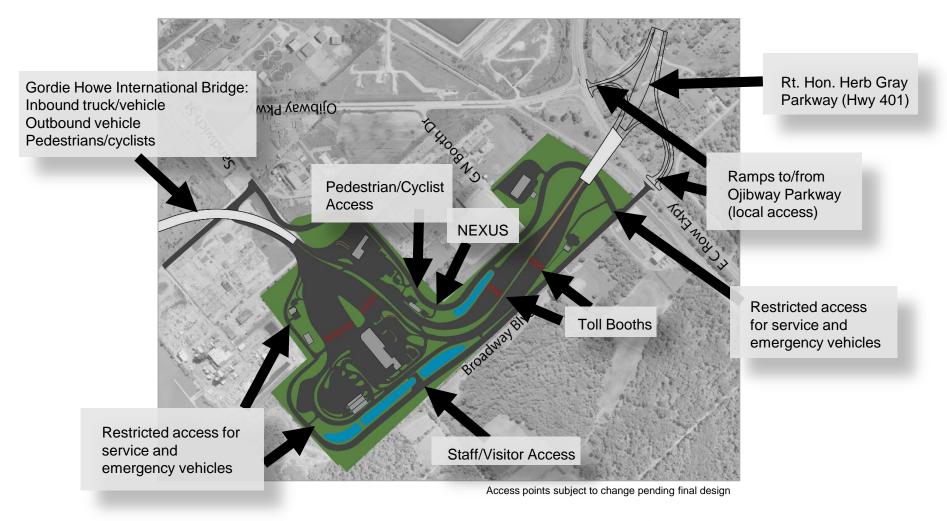
US Traffic Flow to US POE







Canadian Traffic Patterns: Anticipated Access Points







US Works: Property Acquisition

- 634 land parcels are required for the Gordie Howe International Bridge project.
- To date, MDOT has acquired and/or has control of 74 per cent of the required parcels.
- Relocation assistance and support will continue to be provided.
- The condemnation process will be carried out as needed on a parcel-by-parcel basis.

Property by the Numbers

634 total land parcels required

211 residential relocations required

36 business relocations required

74 per cent of total property acquired/in control

146 structures demolished or in demolition process as of June 29, 2017





Historical and Archaeological Documentation

- The Delray community has a rich history, hosting several historic sites including Historic Fort Wayne.
- Current activities include finalization of a report summarizing the documentation and recording of information on Kovacs Bar and St. Paul AME Church.









US Works: Utility Relocation

- Utilities located within the US Port of Entry footprint and the land required for the bridge footings require relocation.
- Many utilities are completing the relocation work themselves or through their preferred contractor.
- Private utility relocation work will occur with no anticipated service interruptions.
- All utility relocation work (Permitted Activity) must comply with municipal guidelines and procedures for notifications, hours of work, noise and disposal of materials as outlined in the permitting documents.
- If you have questions or concerns regarding utility work in your neighbourhood, please contact the utility directly.



Gordie Howe International Bridge



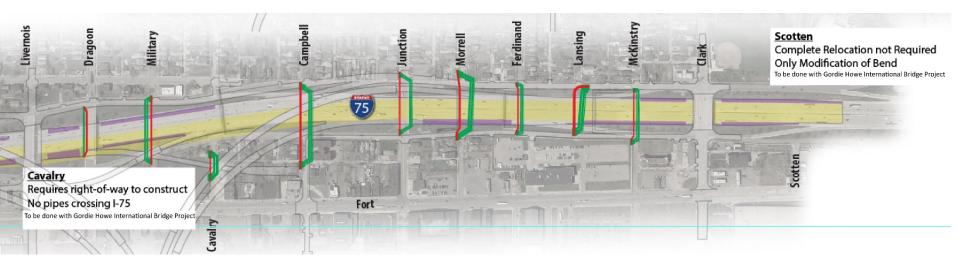


work

regarding upcoming

US Works: Siphons and Combined Sewers

- Several siphons and combined sewer crossings beneath I-75 require relocation and replacement.
- This work is anticipated to take place from August 2017- June 2018.



The locations of siphons and combined sewer crossings which will have their pipes under I-75 mainline pavement installed as part of the Inlay Project.





Canada: Preparatory Activities







Phase 1 (2015-2017)

- A multi-million dollar contract awarded to a local Windsor company to complete three main tasks:
 - Advanced fill placement: more than one million tonnes of granular fill to help compress soil and raise elevations
 - Perimeter access road: a new 4-kilometre road to reroute existing municipal roads and maintain business access
 - Utility relocations: An extensive network of overhead and underground utilities require relocation outside of POE lands.

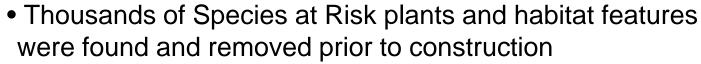
Phase 2 (2017-2018)

 Work totaling an estimated \$86 million awarded for hydro transmission, distribution line relocations and cable accessories.



Canada: Recognizing the Environment







• Two SAR snakes – the Eastern Foxsnake and Butler's Gartersnake – are known to live in the area of the POE.



 Crews working within the POE lands are trained to respond appropriately if a SAR snake or other species is encountered.



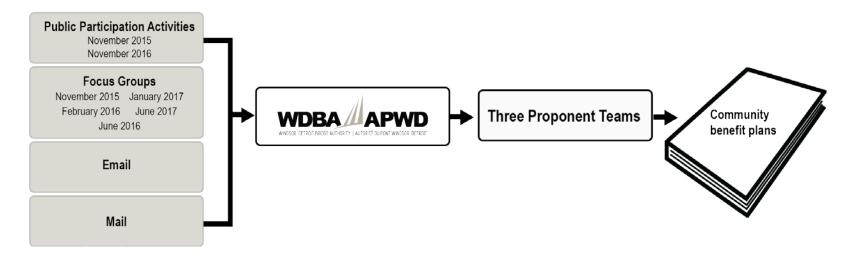
- Enhancements to Broadway Drain play a key role in the POE's stormwater management (SWM) system. SWM ponds collect and clean water from the perimeter access road and empty into the Broadway Drain, where the water flows into the Detroit River.
- The existing drain was re-constructed to provide fish and wildlife habitat, including snake hibernacula.





Community Benefits: Public Input

 More than 200 suggestions for community benefits from Michigan and Ontario residents, business owners, Indigenous Peoples, community leaders



- Proponents will submit community benefits plans to WDBA as part of the RFP submission.
- The private-sector partner will deliver the plan with oversight from WDBA

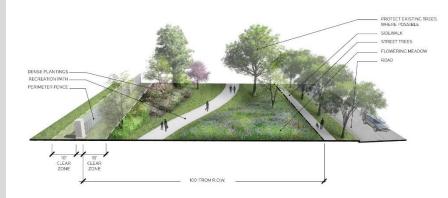




Mitigation Elements: What to expect

In accordance with commitments made during the Detroit River International Crossing (DRIC) study, the following mitigation elements were identified for inclusion during construction of the US components of the Gordie Howe International Bridge:

- 100- ft landscaped buffer to be incorporated in the lands surrounding the perimeter fencing of the Port of Entry.
- Existing trees will be preserved where possible and landscaping will emphasize the incorporation of native species.
- Fence installation surrounding the Port of Entry lands.
- Noise barriers to be installed in locations identified through the DRIC study.
- Port of Entry lighting will minimize impacts to adjacent residents and wildlife.
- Stormwater management facilities will be constructed within the project footprint to ensure adequate site drainage.



The community will continue to have consultation opportunities with the P3 partner during design and construction phases of the Gordie Howe International Bridge project.





The City of Detroit

- MDOT is looking to acquire project-required properties and assets from the City of Detroit and WDBA is interested in leasing lands and acquiring services from the City
- The City of Detroit has entered into a series of agreements one with MDOT, one with the WBDA, and one with the State of Michigan.
 - Those agreements, which identify a total of approximately \$48 million that will be received by the City, must be approved by City Council.
 - Mayor Duggan has presented the agreements to City Council.
- The City of Detroit, not the Gordie Howe project, is determining the specific purposes for which money to it will be used, which include neighborhood improvement, job training and health monitoring.
- Representatives from the City are in attendance at today's meeting and are available to answer your questions.





Questions?





Stay Connected

WDBA is engaging the community and its stakeholders as it works to build the Gordie Howe International Bridge project. There are many ways to stay connected with us.







Follow us at @windsordetroitbridgeauthority



Connect with us at WDBA-APWD



Subscribe to our channel WDBA-APWD



WDBA Website

Our website, wdbridge.com, is your main source for up-to-date information on construction activities, news, P3 procurement process, employment opportunities and corporate reports.



Public Inquiries

Have a question about the project? Not only can you message us through social media, you can call us at 519-946-3038 or email us at info@wdbridge.com.



Our Office

WDBA's office provides a place where you can find information, talk to the team, ask questions and provide feedback. Our offices are located at: 100 Ouellette Avenue, Suite 400 Windsor, ON N9A 6T3



Join the Email list

Join our electronic mailing list by visiting our website and recieve up-to-date information delivered right to your inbox.



